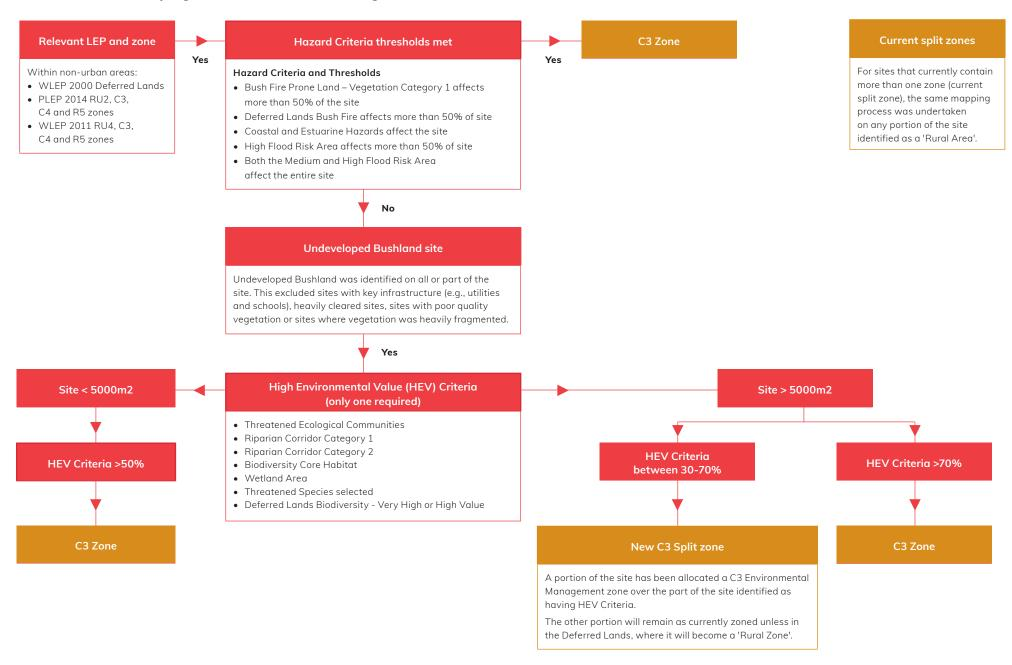
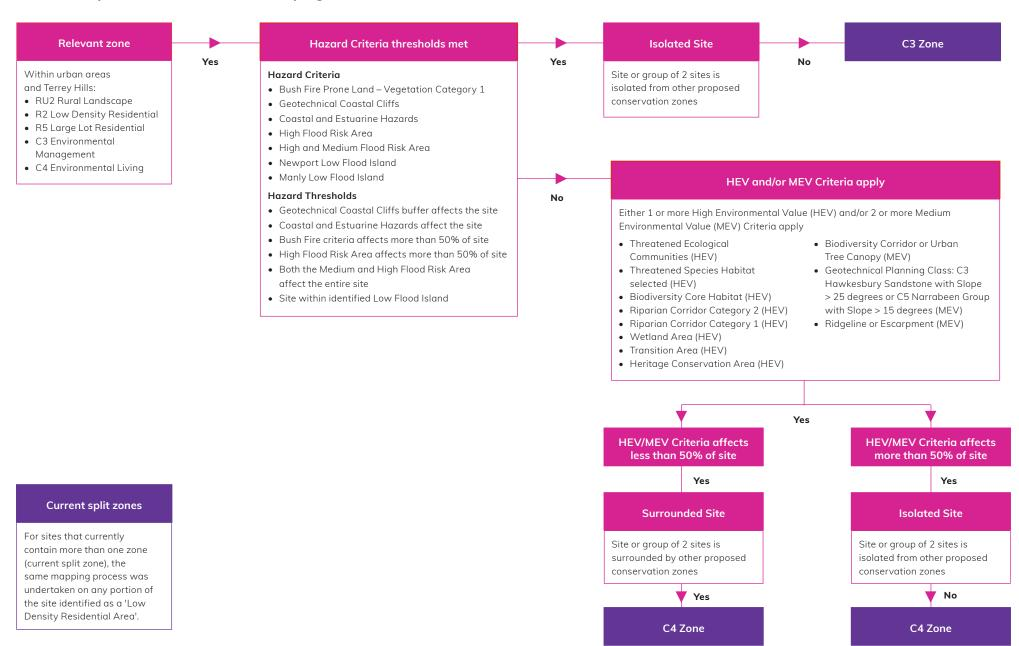
Conservation Zones Review - Mapping Process

Rural Area - Identifying C3 Environmental Management Zones



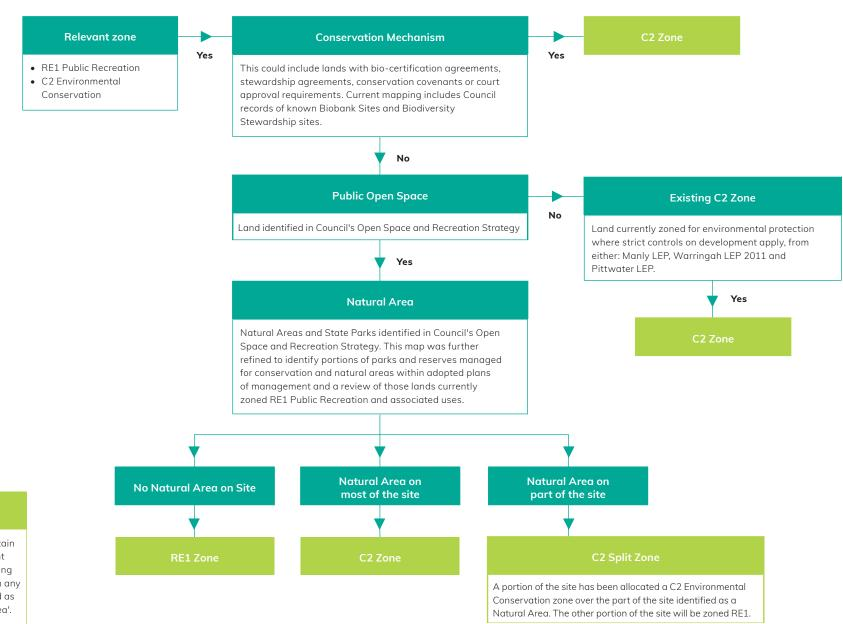
Conservation Zones Review - Mapping Process

Low Density Residential Area – Identifying C3 and C4 Zones



Conservation Zones Review - Mapping Process

Park or Conservation Area - Identifying C2 Zones



Current split zone

For sites that currently contain more than one zone (current split zone), the same mapping process was undertaken on any portion of the site identified as a 'Park or Conservation Area'.